
ZONING MAP of FRANKLIN TOWNSHIP

Adams County, Pennsylvania

Legend



Agricultural



Commercial




Industrial



Open Space



Residential



Village Overlay



1 inch = 2,500 feet


0 1,250 2,500 5,000 7,500

10,000

1. THIS MAP WAS BASED ON GIS DATA RECEIVED FROM THE COUNTY OF ADAMS, GIS / MAPPING DEPARTMENT. ZONING DATA WAS BASED ON THE PREVIOUS ZONING MAP DATED 10/10/1995 AND REVISIONS PROVIDED BY FRANKLIN TOWNSHIP. IT IS NOT INTENDED TO REFLECT A MUNICIPAL BOUNDARY SURVEY. ROAD AND PARCEL LOCATIONS ARE CONSIDERED APPROXIMATE AND ARE SHOWN FOR GRAPHICAL PURPOSES ONLY.

2. REVISIONS TO ZONING AREAS WERE MADE ALONG THE RT. 30 CORRIDOR IN THE McNIGHTSTOWN AREA (ADDED COMMERCIAL ZONE), AND IN THE MICHAUX STATE FOREST AREA (REVISED COMMERCIAL & OPEN AREAS).

* UPDATED WITH NEW PARCELS PROVIDED BY ADAMS COUNTY GIS / MAPPING DEPARTMENT ON JANUARY 28,



 NO.
 DATE
 REVISIONS

 1
 10/10/1995
 DATE OF ADOPTION

 2
 4/24/2002
 SEE NOTE #2

 3
 7/11/2005
 REVISED INDUSTRIAL AREA



